
LOCAL OFFICIALS MEETING

February 7, 2023





AGENDA

- Project Locations/Background
- Existing Conditions
- Purpose and Need
- Proposed Improvements



PROJECT LOCATION

Somerset County

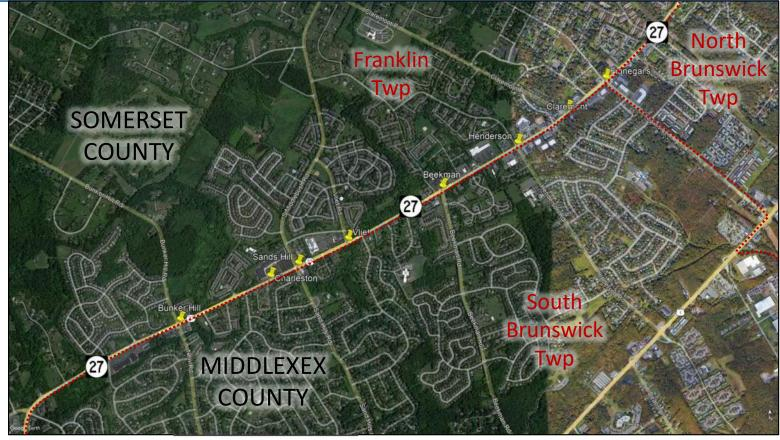
Franklin Township

Middlesex County

- North Brunswick Township
- South Brunswick Township

NJ Route 27 - Bunker Hill Road to Finnegans Lane





PROJECT BACKGROUND

Problem Statement

 Systemic pilot project to increase visibility of signal heads on the state highway system

Supporting Reasons

 RT 27 is part of a segment that ranks #7 on the 2019 Segment-Roadway Corridor List

Project Goals

 Installation of backplates with retroreflective borders and snow scoops to signal head visors at 8 project intersections

PROVEN SAFETY COUNTERMEASURE

Retroreflective Backplates

Backplates added to a traffic signal head improve the visibility of the illuminated face of the signal by introducing a controlled-contrast background.

 Improved visibility of a signal head with a backplate is made even more conspicuous by framing it with a 1- to 3-inch yellow retroreflective border.



Reduction in Total Crashes




Signal backplate framed with a retroreflective border. Source: FHWA



EXISTING



EXAMPLE (with backplates)





EXISTING CONDITIONS

Evaluation

- Traffic Analysis
 - Existing AM, MID, PM & SAT Synchro models developed
 - Overall intersections LOS D or better for all time periods.

Crash/Safety Review

- January 2017 to December 2019
- 524 crashes (0 Fatality, 146 Injury)
- Corridor crash rate in 5 of 6 sections exceeds statewide average
- Predominant crash types (77% of total):
 - Same Direction Rear-End
 - Same Direction Sideswipe
 - Angle



PURPOSE AND NEED

Project Purpose

 To improve safety at existing signalized intersections on the State Highway System in the central region by installing backplates with retroreflective borders and snow scoops on signal equipment.

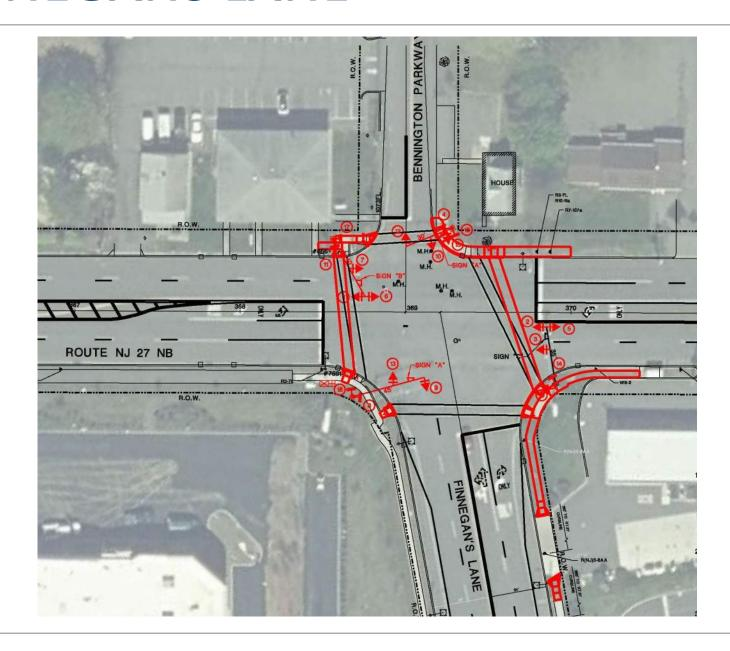
Project Need

- Improve safety
 - NJ 27 is part of the segment that ranks # 7 on the 2019 Segment List (State System Roadway Corridor List, 2014-2016 crashes) between MP 8.66 10.66.

PROPOSED IMPROVEMENTS

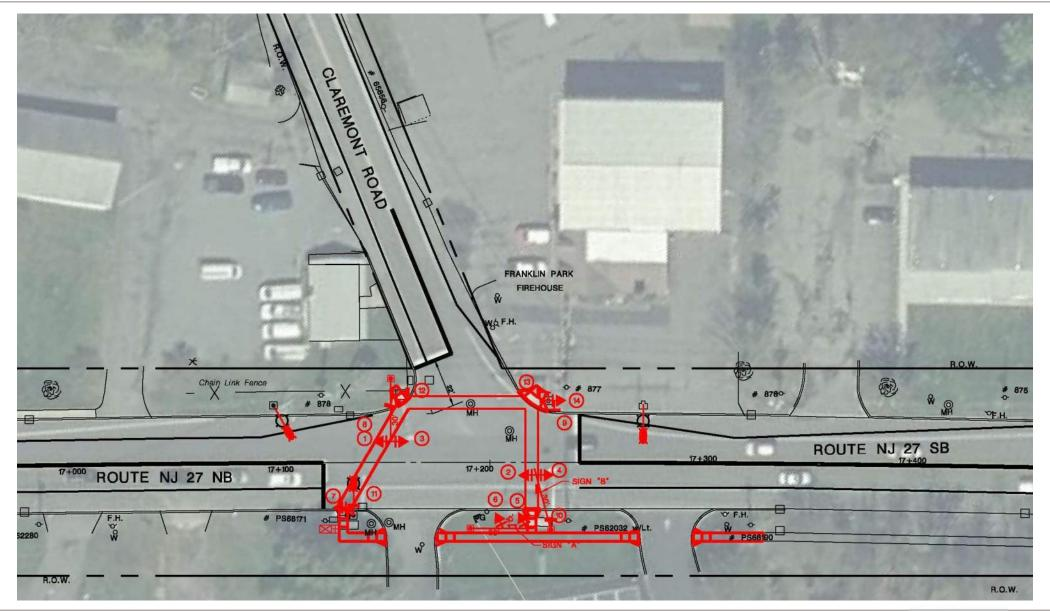
- Intersection Improvements
 - Signal upgrades with backplates
 - ADA compliance
 - Lighting
 - Pedestrian accommodations
 - Push buttons, Ped heads
 - Sidewalk connectivity/Transit access
 - ✓ Finnegans Ln
 - ✓ Claremont Rd
 - ✓ Beekman Rd
 - ✓ Charleston Pl (mid-block)
 - ✓ Bunker Hill Rd

FINNEGANS LANE



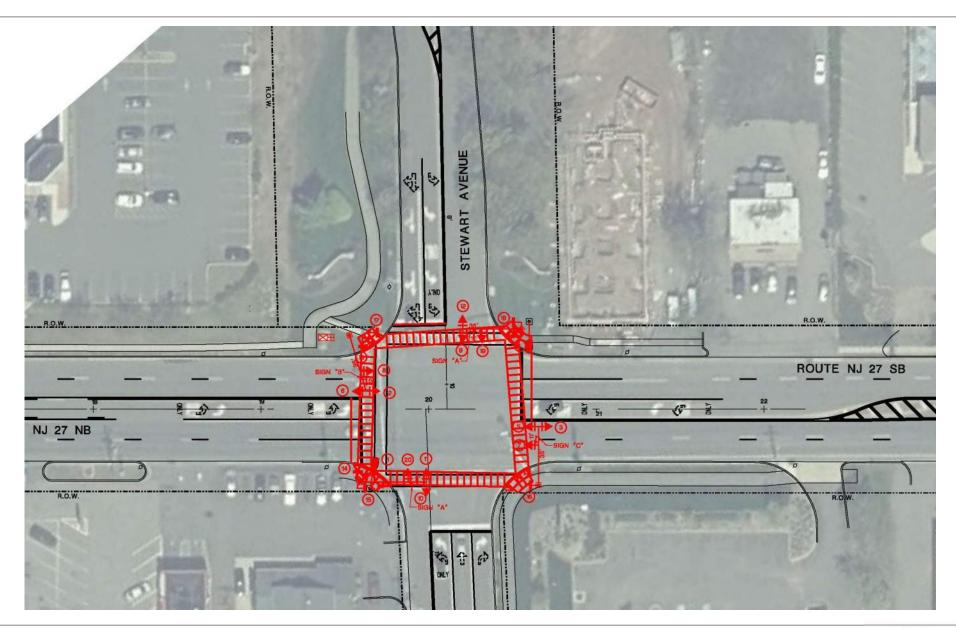


CLAREMONT ROAD



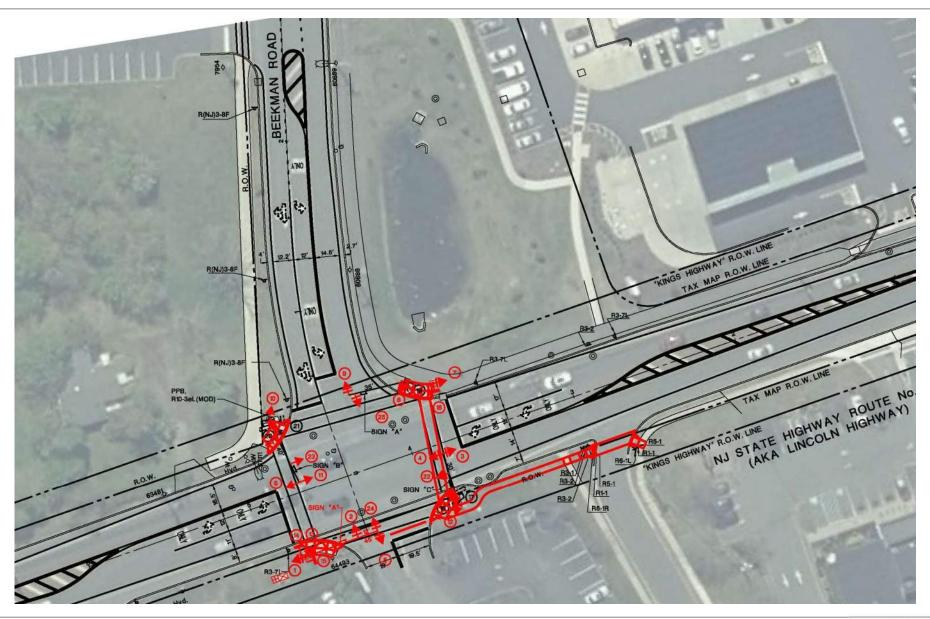


HENDERSON ROAD



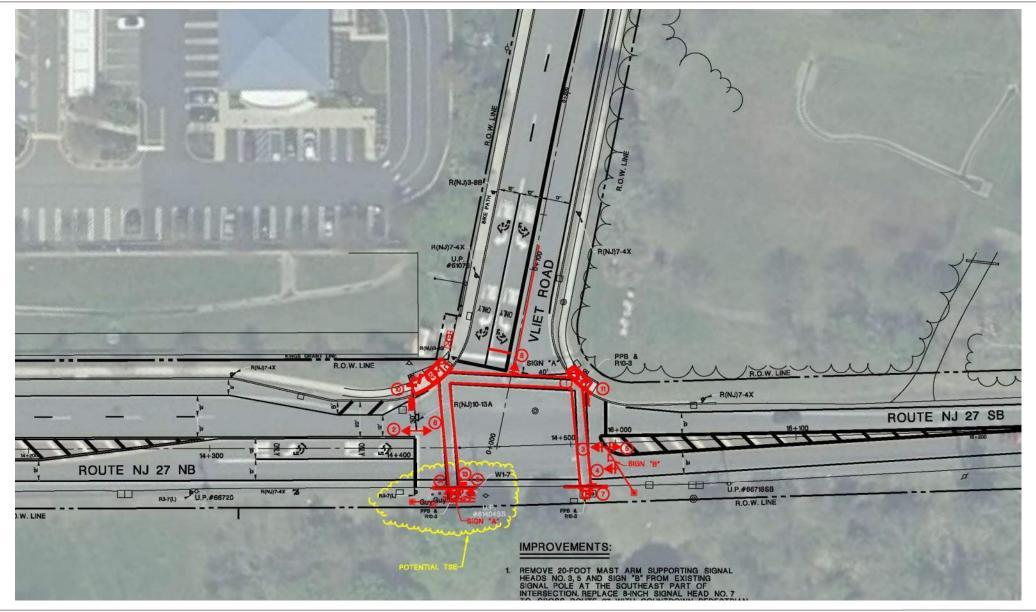


BEEKMAN ROAD



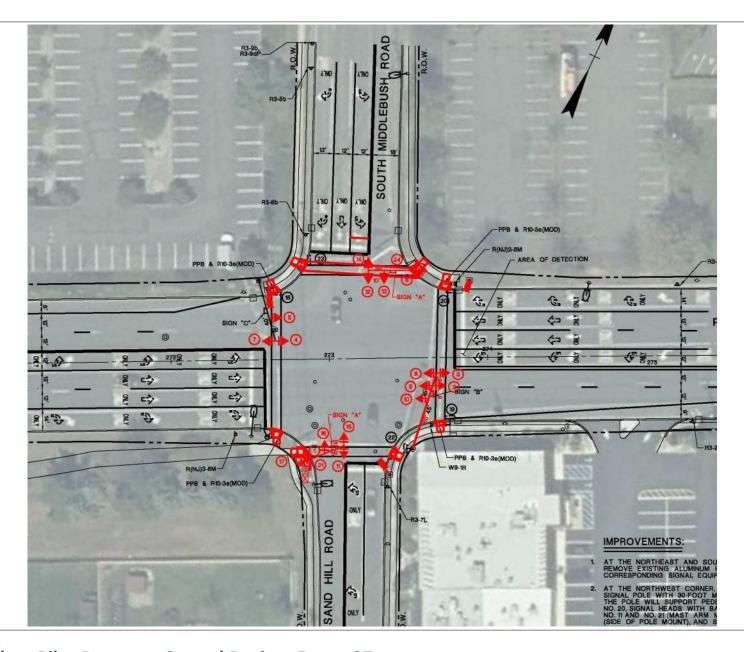


VLIET ROAD



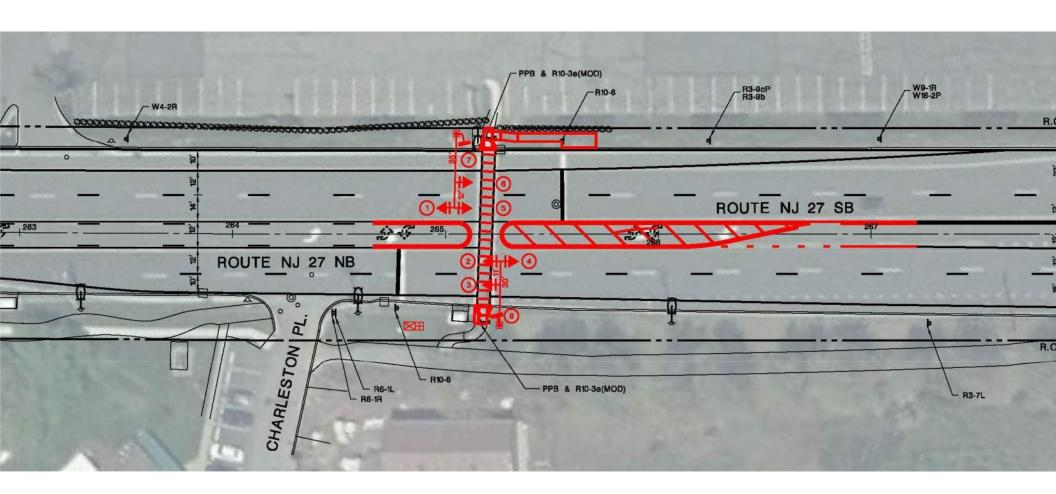


SAND HILL ROAD

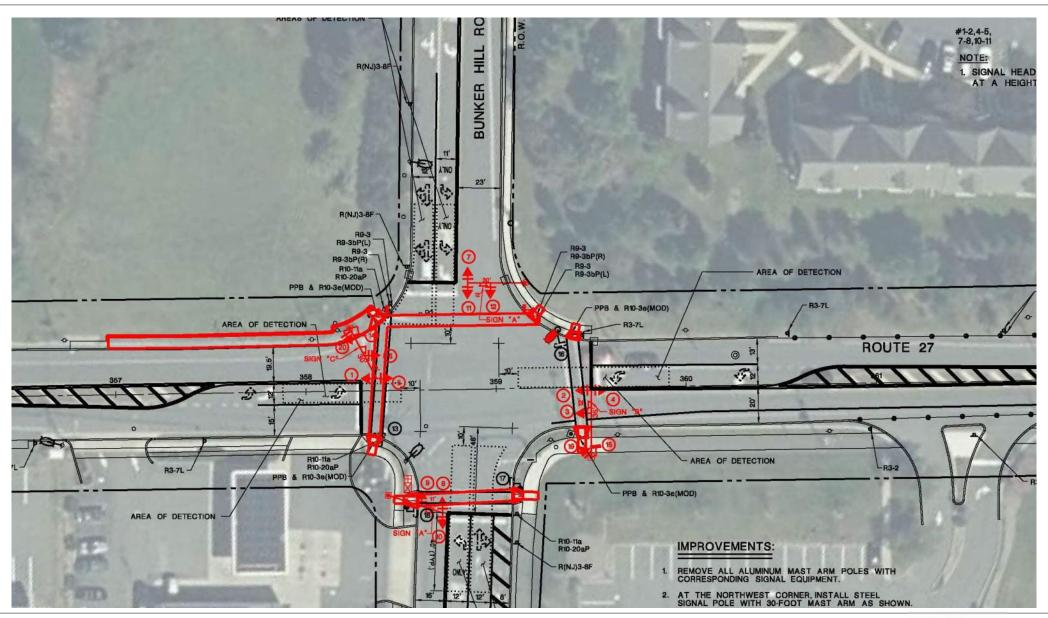




CHARLESTON PLACE (MID-BLOCK)



BUNKER HILL ROAD





NEXT STEPS

- Address comments received from Local Officials Briefing
- Complete report and advance to Final Design (FD)

LOCAL OFFICIALS MEETING

February 7, 2023

QUESTIONS?